TSXV: OMM



# Placer Recovery and Lode Gold Exploration

At Wingdam

October 2022

#### **Forward Looking Statements**



# This presentation is for information purposes only and does not constitute an offer to sell or a solicitation to buy any securities

This presentation includes certain "forward-looking statements" within the meaning of applicable securities legislation. These statements are based on management's current expectations and are naturally subject to certain uncertainty and changes in circumstances. Actual results may vary materially from the expectations contained herein due to changes in economic, business, competitive and/or regulatory factors. Omineca Mining and Metals Ltd. ("Omineca" or the "Company") is under no obligation to (and expressly disclaims any such obligation to) update or alter its forward-looking statements whether as a result of new information, future events or otherwise. The reader is cautioned not to place undue reliance on forward-looking statements.

A qualified person has not done sufficient work to classify the historical estimates contained herein as current mineral resources or mineral reserves, the Company is not treating the historical estimate as current mineral resources or mineral reserves and the historical estimate should not be relied upon.

#### **Share and Capital Structure**



Listing	TSXV: <b>OMM</b>
Shares I/O	136.6 million
Warrants	25.4 million
<b>Options</b>	13.1 million
<b>Fully Diluted</b>	175.1 million
Management and Insiders	~42.4%

- Expanded exploration program for 2022
- Underground Paleoplacer Program (CapEx and Startup Separately Funded)

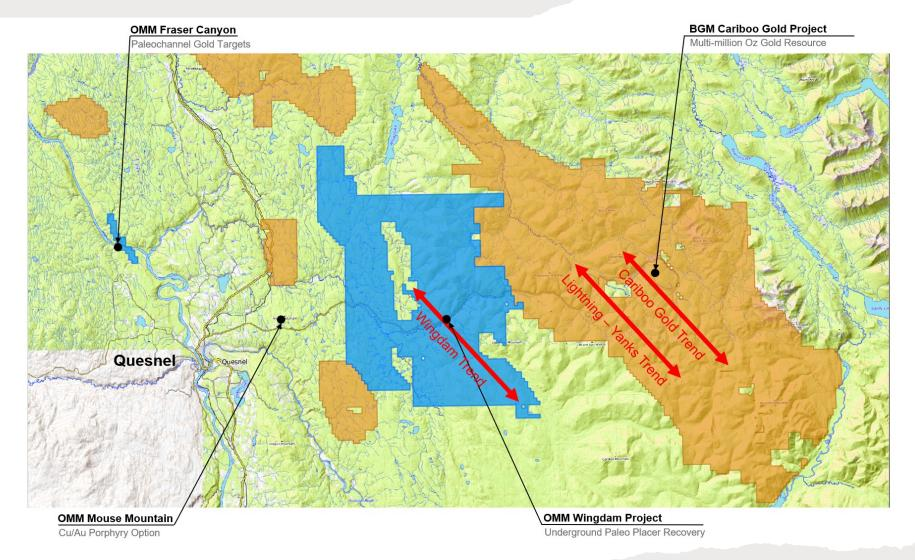
#### The Cariboo Mining District South Central BC

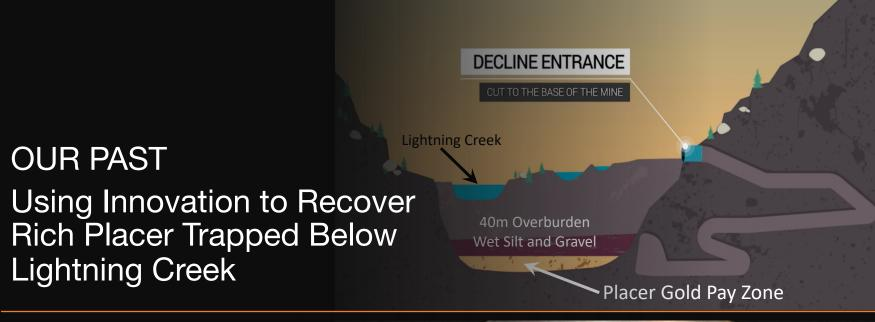
We added to our land position




#### **Synopsis**

### Wingdam Gold Exploration & Placer Recovery













5.4kg (173.4 oz) of Placer Gold Recovered 2012


# 2022

We are underground

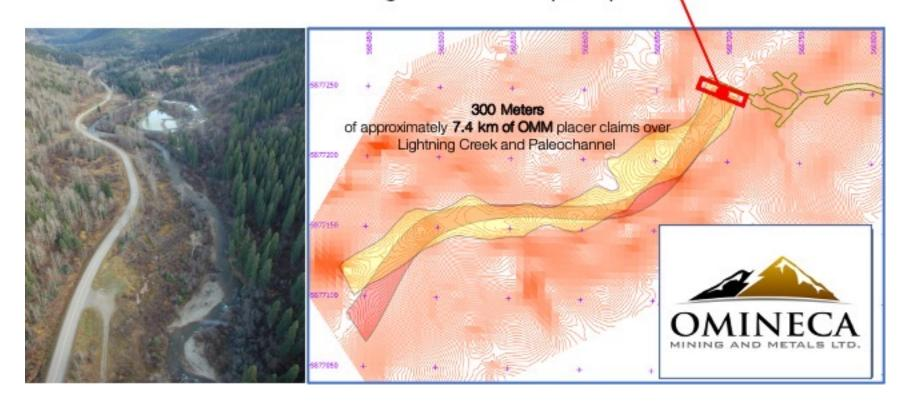


### Wingdam Camp - In Perspective



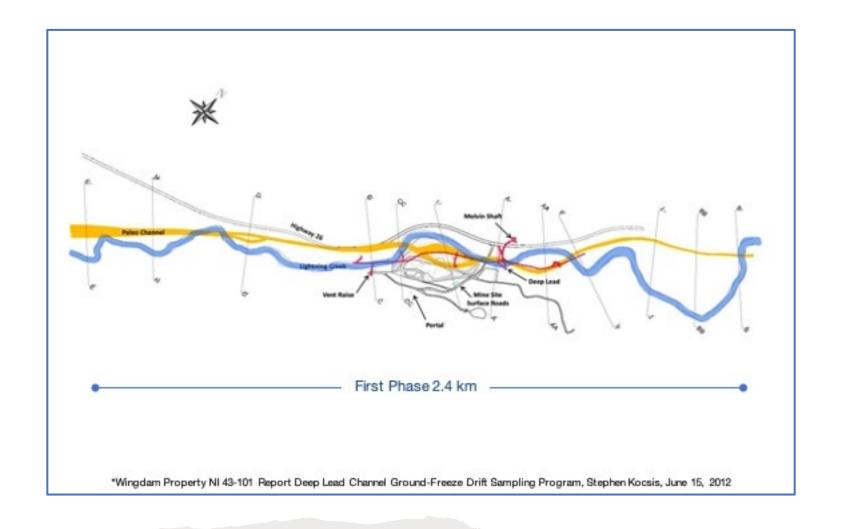


Test sample recovered 5.4 kilos (173.5 ounces) from 2.4m wide 23.4m long crosscut drift (2012)



### **The First 300 Meters**

of ~17km of Potential Paleochannel (for scale, 2.4m wide X 125 = 300m)




# 2.4 km of Paleochannel Well Defined by Historic Drilling

### **Underground DRILLING**

Pilot holes, drain holes and holes for grout



# Wingdam Underground **DRILLING**



#### **Road Header**

#### What it Looks Like



# Wingdam Underground **Drifting and Breakthrough**





#### Roadheader


### **Footwall drifting and Crosscut**







### Wingdam Wash Plant





Wingdam Underground **Drifting and Bedrock Mineralization** 





# Wingdam Underground Hard Rock Mineralization






# Wingdam Underground Hard Rock Mineralization



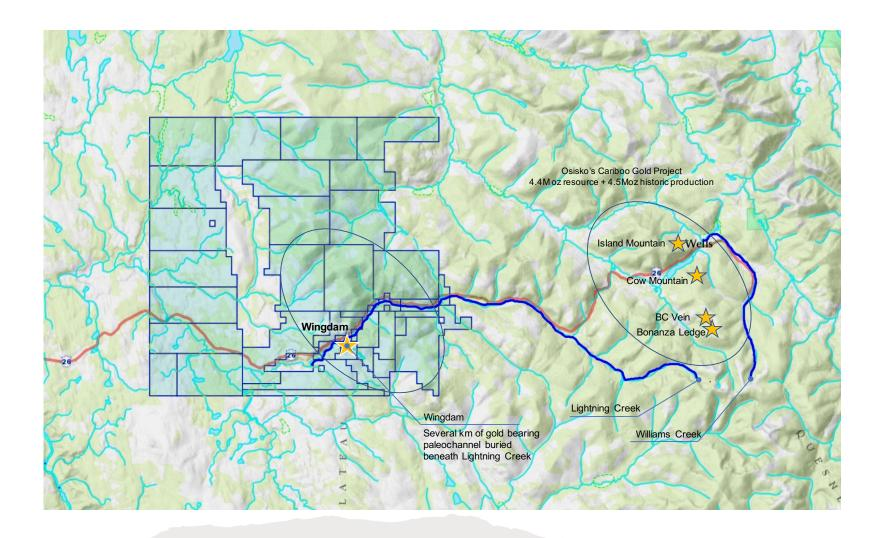


Where Did This Rich Placer Gold Beneath Lightning Creek Come From?



Is it Analogous to Barkerville and Williams Creek?



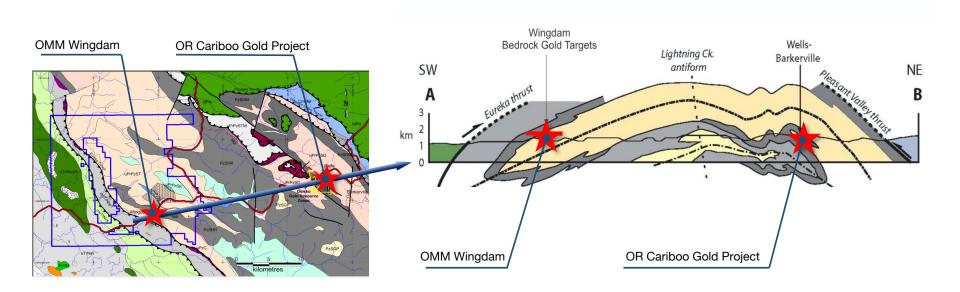


Wingdam – Lightning Creek / Barkerville – Williams Creek

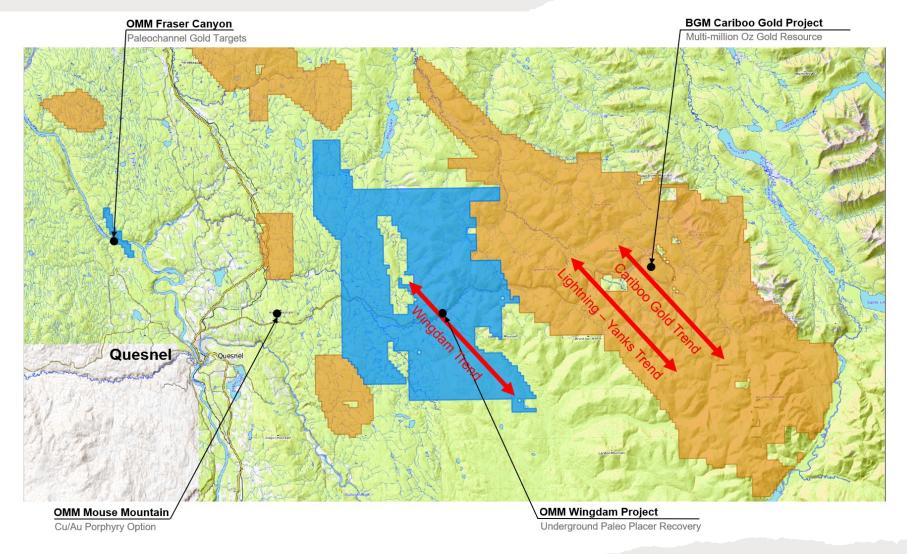
# Mirror Image Geology – Wingdam & BGM 25km Apart

2 Parallel NW-SE Structures

#### Mirror Image Geology

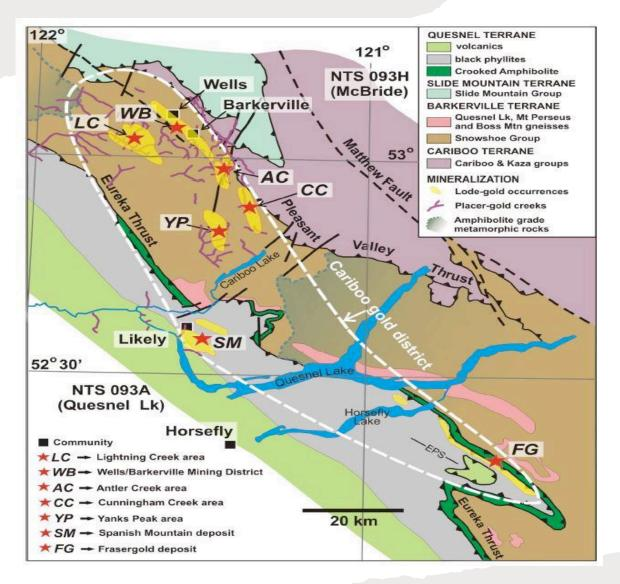


# **Synopsis** – Wingdam Gold Exploration & Placer Recovery



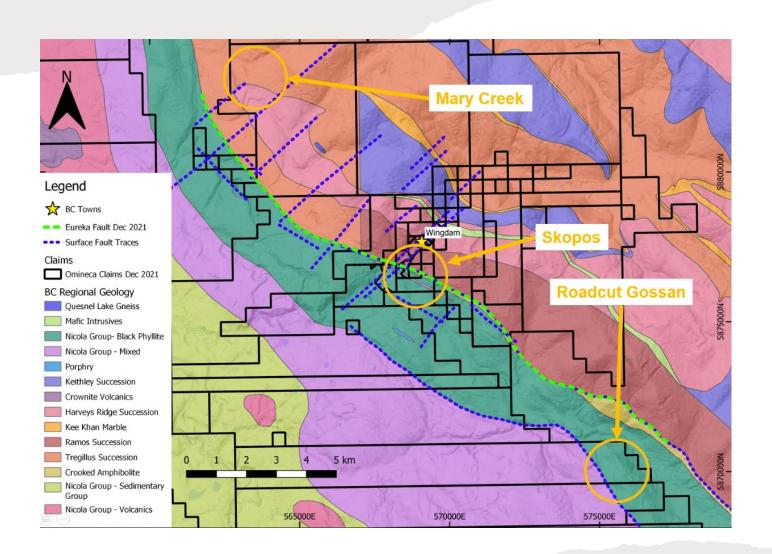
#### **Targets and Wingdam**

#### Major NW-SE Trend

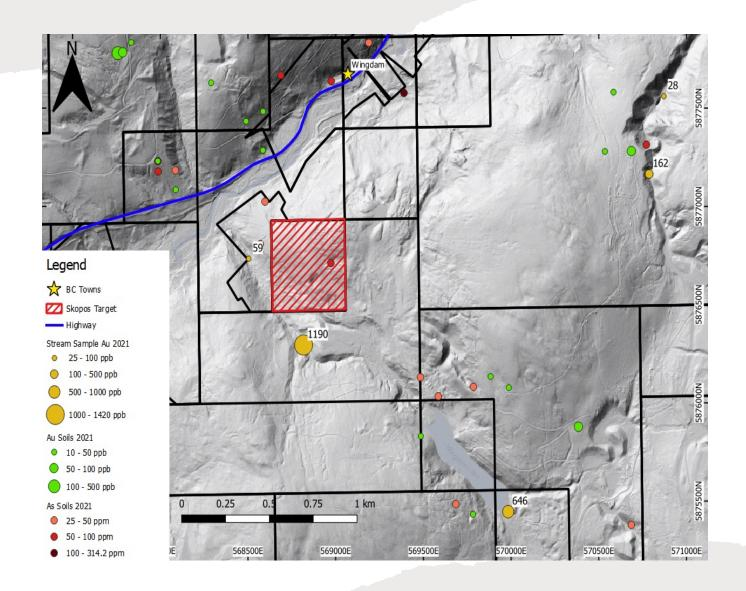


#### **Exploration**


### Targets on Trend



# **Skopos Target** – 2022 Target South and Downstream from Wingdam



## **Skopos Target** – 2022 Target South and Downstream from Wingdam



## **Skopos Target** – 2022 Target South and Downstream from Wingdam






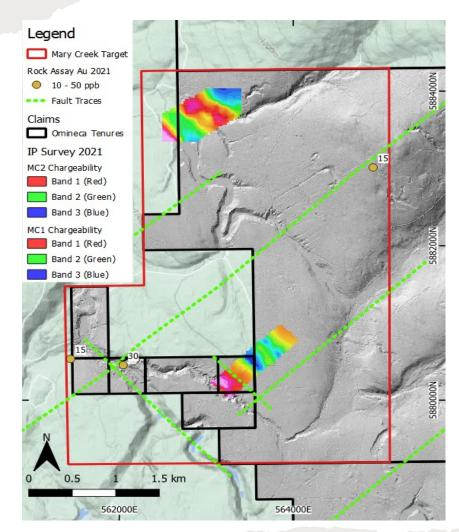
# **Skopos Target** – 2022 South and Downstream from Wingdam





#### Mary Creek – 2022 Target Area





### **Core Mineralization**

